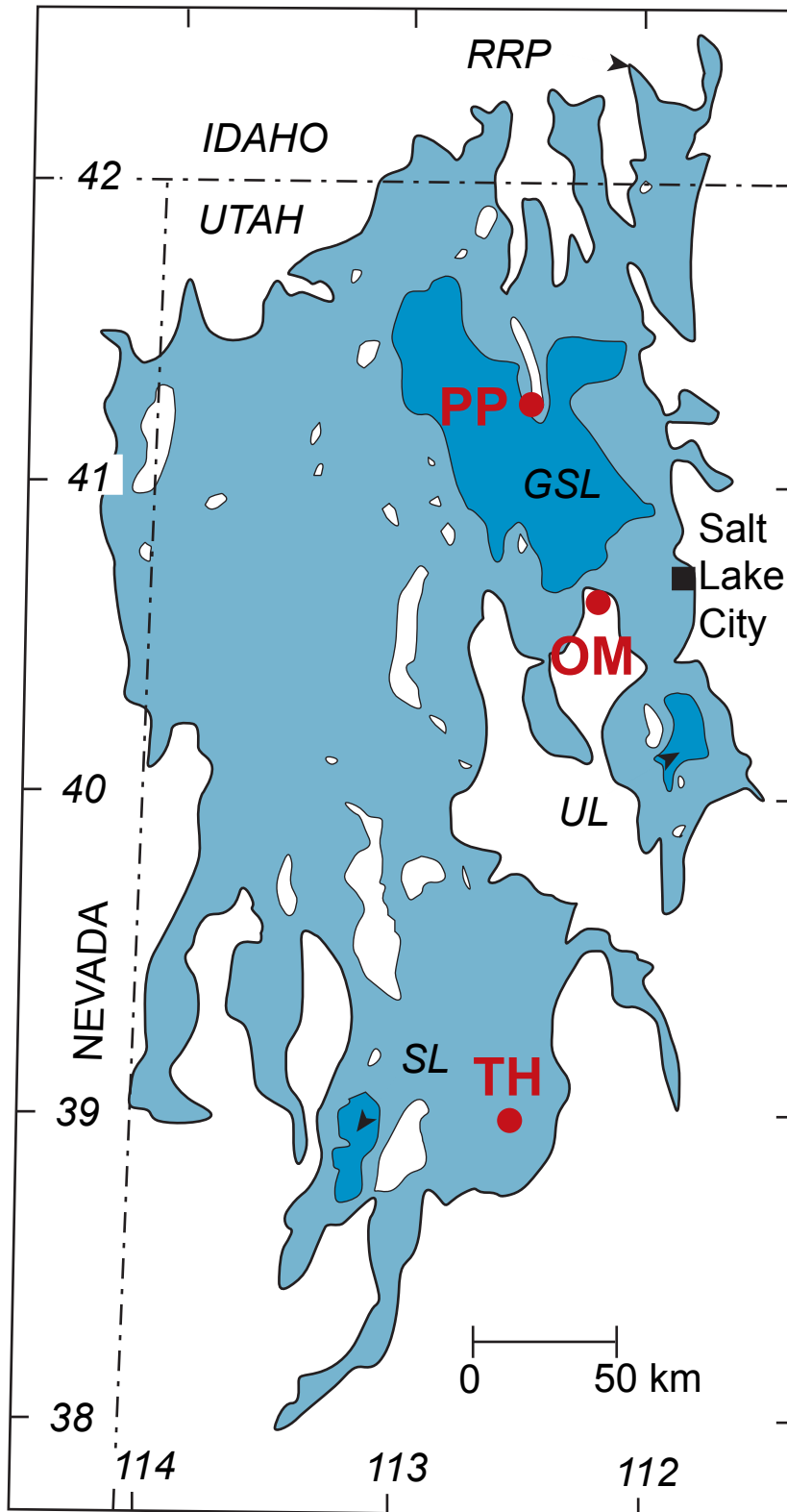




MAXIMUM EXTENT OF PLEISTOCENE LAKE BONNEVILLE, UTAH



 Maximum Extent of Lake Bonneville

 Extent of Present-Day Lakes

SAMPLING SITES

TH Tabernacle Hill
(Basalt)

PP Promontory Point
(Quartzite)

OM Oquirrh Mountains
(Carbonates & Quartzite)

OTHER PERTINENT FEATURES

RRP Red Rock Pass

GSL Great Salt Lake

UL Utah Lake

SL Sevier Lake

Modified after
Oviatt et al. (1992)